Pillars of the community

London's 20-minute neighbourhoods




Local neighbourhoods are being scrutinised by home movers more than ever. What does Outer London offer buyers looking for amenity-rich and walkable communities?

The quality and convenience of our local neighbourhoods took centre stage during the pandemic. Now, with COP26 shifting attention to the environment, the focus on sustainable, walkable communities is likely to intensify. Home movers, who are currently living with a lasting legacy of home / hybrid working, will also be scrutinising potential neighbourhoods in a different way.

The 20-minute neighbourhood is an urban development concept based on the idea that amenities and services could be reached within a 20-minute walk. It has risen quickly in the minds of policymakers and the public worldwide.

Our research highlights the most walkable neighbourhoods in Outer London. This independent analysis evaluated and ranked 470 Outer London neighbourhoods*. For each, we assessed amenities considered by planners to be an integral part of a 20-minute walkable neighbourhood.

Where are the most walkable neighbourhoods in Outer London?*



West Brent, Ealing, Harrow, Hillingdon & Hounslow
East Barking & Dagenham, Bexley, Havering, Newham,
Redbridge & Waltham Forest
South Bromley, Croydon, Kingston Upon Thames, Merton,
Richmond upon Thames & Sutton
North Barnet, Enfield & Haringey

Source: Dataloft, VOA, OS, Land Registry
*Top 10% based on ranking

2041 target

80% of trips

to be by cycle, foot or public transport

Source: Mayor of London

Connectivity

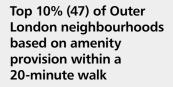
For Londoners, the connectivity between places (most commonly by Tube) across the Capital also remains an important consideration for buyers. House price growth will be driven by well-connected neighbourhoods that also offer quality amenities within a 20-minute walk.



We continue to help landowners and developers optimise their schemes for their exit strategy. Sites with characteristics such as: within a regeneration area, within a walkable neighbourhood, close to green open space or well-connected by tube, rail and cycle superhighway, will usually have the greatest potential.

John East – Director, Land and New Homes, KFH

^{*}Based on OS Gazetteer.



Inner London
Outer London

Methodology

Using the Dr Wei Yang model (see back page), the number of amenities by category, within a 5, 10, 15 and 20-minute walk, was calculated for 470 neighbourhoods in Outer London. Each neighbourhood was ranked from one to 470. Upton Park was ranked as number one, having the most amenities and therefore being the most walkable.

Source: Dataloft, VOA, OS, Land Registry



N.B. The location of the neighbourhood is shown by the central point. 20-minute walkable neighbourhoods can overlap and cross borough boundaries. The average walking speed used to calculate the radii from the neighbourhood centres was 5km per hour.

Potential exists for uplift in average house prices in walkable neighbourhoods compared to borough averages

Neighbourhood	Borough	Amenity ranking* 1 = most walkable	Potential value uplift**
Croydon	Croydon	3	21%
Plaistow	Newham	19	18%
Wood Green	Haringey	22	20%

^{*}Ranking out of 470 Outer London neighbourhoods

Croydon

Small green space

l Play area

42 Bus stops

48 Restaurants
15 Cafés

32 Pubs

818 Shops

5 Primary schools

4 Nurseries

5 Hairdressers

4 Elderly care

1 Large green space

6 Gyms

3 Secondary schools

14 Woodlands

2 Playing fields

Case study

28 Places of worship

7 Community centres

18 Banks

Post Office

Further education colleges

Minutes' walk 5

10


15

20

^{**}Average sale price for neighbourhood catchment compared to borough average in last 12 months, using Land Registry price paid data for all property

The 20-minute neighbourhood

Lockdowns and the growing green movement are adding weight to this planning concept. The premise is that everyday amenities should be within a 20-minute walk/cycle.



Source: Dr Wei Yang, Dataloft

Building beautiful, walkable, sustainable places

On 20 July the then Secretary of State for Housing, Robert Jenrick, announced a range of measures intended to revolutionise planning by aiming to preserve quality, beauty and sustainability at the heart of local decision making. It was anticipated that the measures will improve community infrastructure, champion neighbourhood design and support walking and cycling to boost health and wellbeing. The measures include: a National Model Design Code, an updated planning framework and the creation of the Office for Place and The Advisory Board.

Our vision is to help families, neighbourhoods, councils, landowners, housebuilders and developers more easily create places in which our communities can prosper. Nicholas Boys Smith, Chair of Advisory Board for the Office for Place.

The cabinet reshuffle and appointment of Michael Gove as the new housing minister has put the planning reforms on hold, with the focus set to be on overlooked families and levelling-up of regional inequalities.

Funds for London's town centres

On 21 July the Mayor of London, Sadiq Khan, announced that 35 town centres across London, including Acton, Bromley, Crystal Palace and Peckham, will each be given £20,000 to help protect their future after being adversely hit by the pandemic. The projects will help to bring vacant properties back into use, protect cultural spaces and support high street employment. These include a strategy for Acton High Street bringing together bids from community groups and the transformation of an old car park in Crystal Palace to provide flexible and affordable workspace.



Pavement licences for outside dining extended until September 2022

Available for comment or discussion:

John East FNAEA

Director, Land and New Homes T 020 3486 2250 | jeast@kfh.co.uk For more information please contact:

Bridget O'Connor

Communications Manager E press.office@kfh.co.uk

dataloftconsult

Data, analysis, editorial and design by Dataloft dataloft.co.uk

Kinleigh Folkard & Hayward

This report is produced for general information only. Whilst every effort has been made to ensure the accuracy of this publication, KFH accepts no liability for any loss or damage of any nature arising from its use. At all times the content remains the property of KF under copyright and reproduction of all or part of it in any form is prohibited without written permission from KFH.

Date of publication: October 2021 Kfh.CO.UK